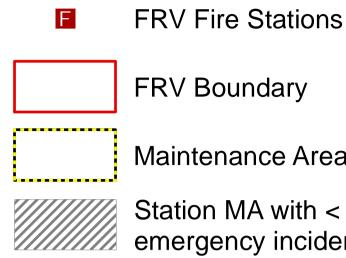


This measure applies a benchmark of 9.2 minutes for all EMR.

Calls under Normal Road Conditions and outside the FRV Fire District have been excluded.

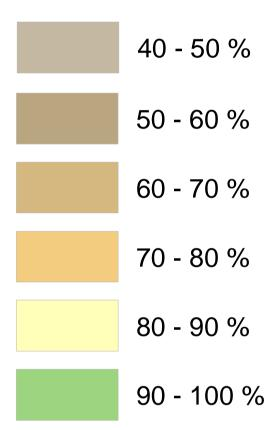


FRV Boundary

Maintenance Area

Station MA with < 10 Station MA with < 10 emergency incidents.

Within Target Percentage







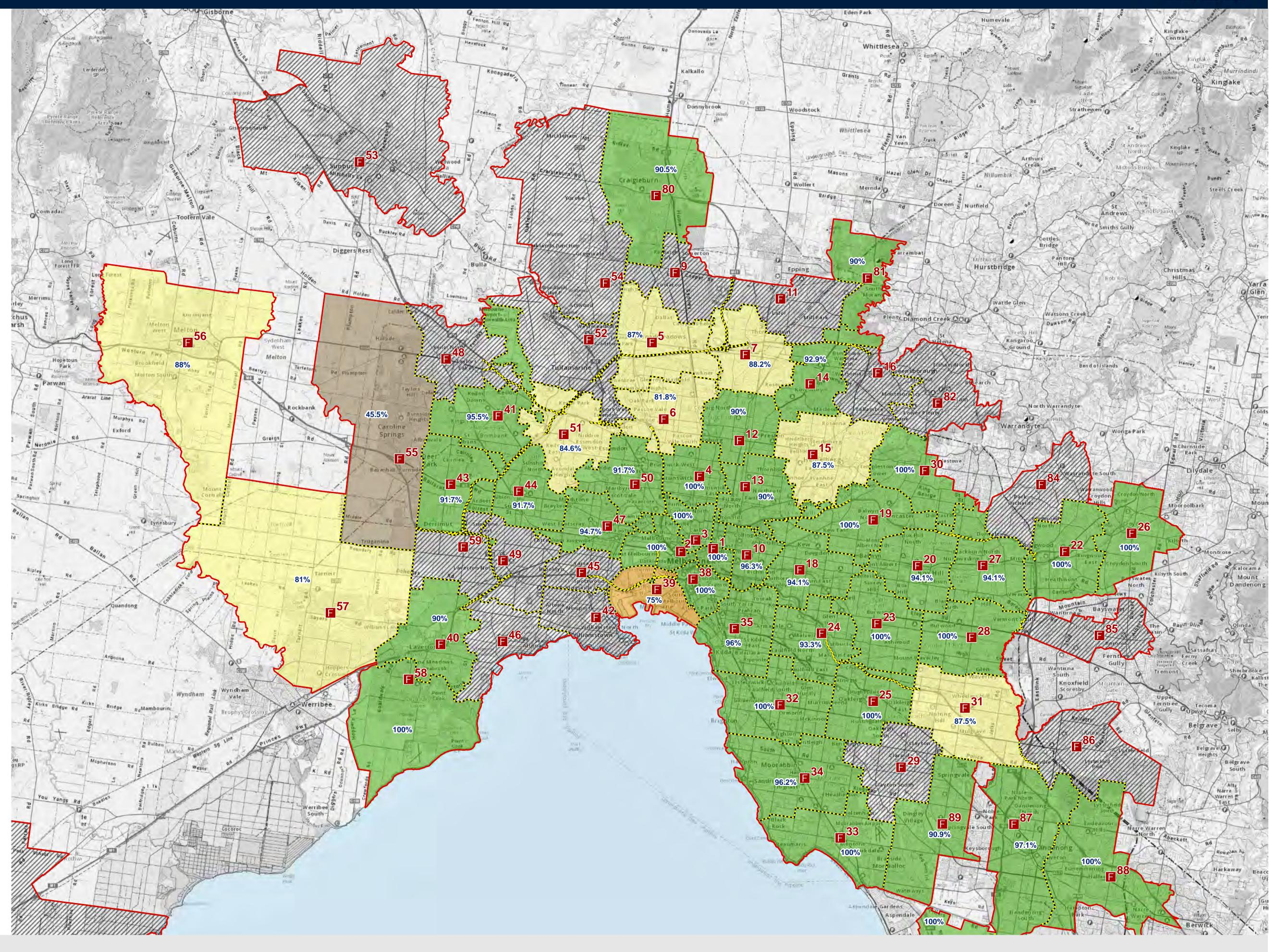
(c) State Government of Victoria 2021

This map is a snapshot generated from Victorian Government data as well as data from various other sources. This does not guarantee that the publication is without flaw of any kind or is wholly appropriate for your particular purposes and therefore disclaims all liability for error, loss or damage which may arise from reliance upon it. All persons accessing this information should make appropriate enquiries to assess the currency of the data.

Copyright Notice:

Published edition, original works and this compilation (c) Spatial Vision Innovations Pty Ltd, Australia 2021

FRV Business Intelligence & GIS Map produced: 29 June 2021 Request ID: A00005929



Response time data for Fire Rescue Victoria (FRV) appliances responding to Emergency Medical Response incidents in the FRV Fire District where the FRV appliances are primary appliances (1st appliance onscene), from 1 October 2020 to 31 December 2020.

