


This measure applies a benchmark of 7.7 minutes for all SF.

Calls under Normal Road Conditions and outside the FRV Fire District have been excluded.



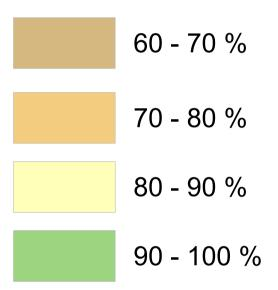
FRV Fire Stations

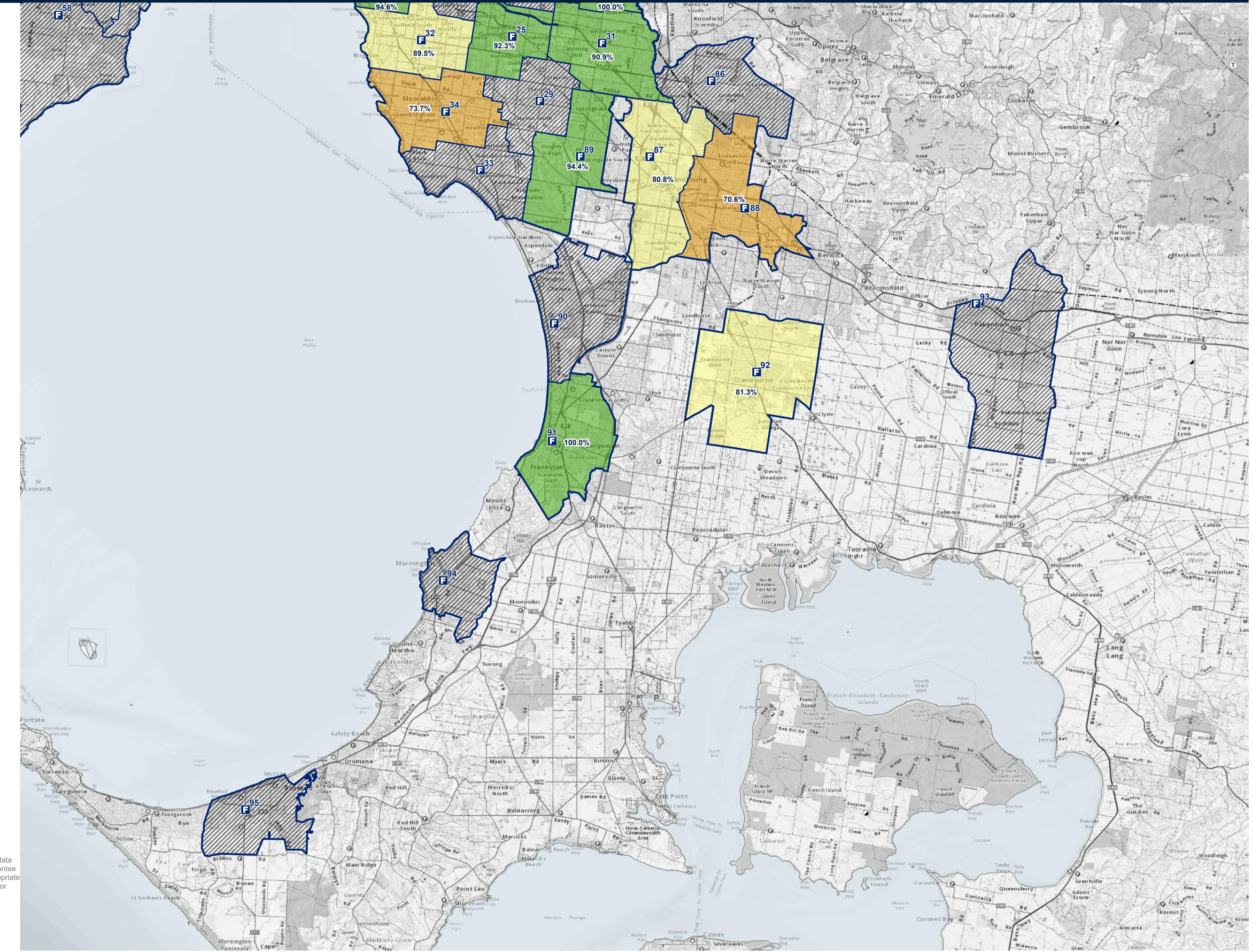
FRV Boundary


Maintenance Area

Station MA with < 10 emergency incidents.

Within Target Percentage







(c) State Government of Victoria 2022 This map is a snapshot generated from Victorian Government data as well as data from various other sources. This does not guarantee that the publication is without flaw of any kind or is wholly appropriate for your particular purposes and therefore disclaims all liability for error, loss or damage which may arise from reliance upon it. All persons accessing this information should make appropriate enquiries to assess the currency of the data.

Scale 1:120,000

Copyright Notice: Published edition, original works and this compilation (c) Spatial Vision Innovations Pty Ltd, Australia 2022

Response time data for Fire Rescue Victoria (FRV) appliances responding to Structure Fires in the FRV Fire District where the FRV appliances are primary appliances (1st appliance onscene), from 1 October 2021 to 31 December 2021.

